



## Agenda

- Project Overview
- How You Can Participate
- Questions







# PROJECT OVERVIEW

## Reconstruction of Hennepin Avenue S from Douglas Avenue to Lake Street







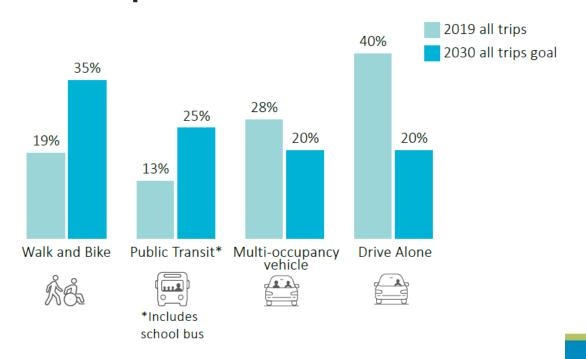




## **City Policy Guidance**

- Complete Streets Policy (2016)
- Vision Zero Action Plan (2019)
- Transportation Action Plan (2020)



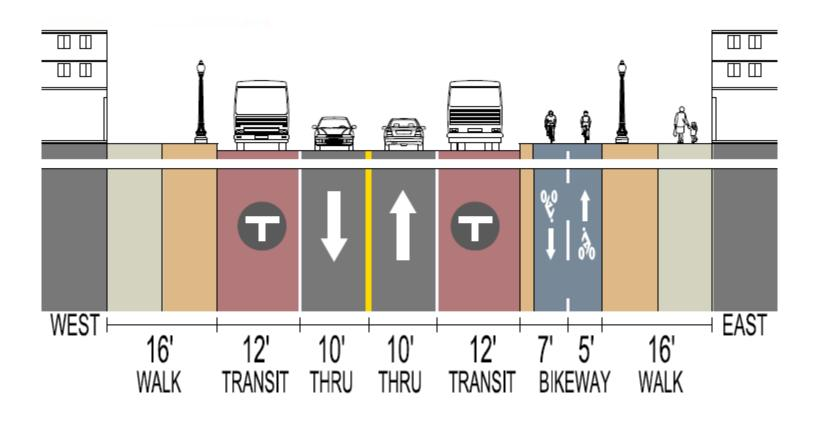




Source: Metropolitan Council Travel Behavior Inventory, 2019



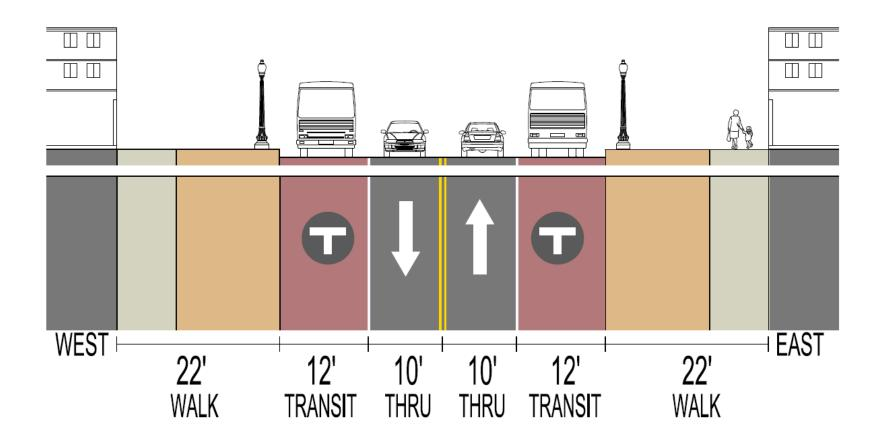
## **Option 1 With Bikeway**







## **Option 2 Without Bikeway**





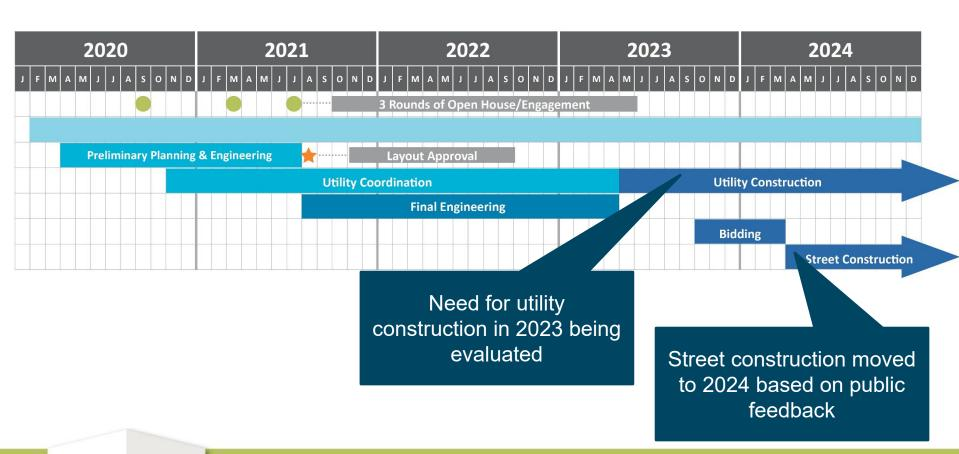
## **Alternate Bikeway Routes**

- If bikeway is not included on Hennepin:
  - Develop protected bicycle facilities near Hennepin with improved east-west connections to Hennepin
  - Explore opportunities for hybrid options
    - Partial length on Hennepin, partial length nearby





#### Schedule









## HOW YOU CAN PARTICIPATE



### **Project Engagement**

## Open House #1 - April 2018

- Existing Conditions
- Inform Federal Funding Application

### Open House #2 - Fall 2020

Share
 Design
 Concept
 Cross
 Sections

#### Open House #3 - Spring 2021

Share Concept Layouts

#### Open House #4

- **Summer 2021**
- Identify Preferred Design





## **Project Engagement**

- Project website: <u>minneapolismn.gov/projects/HennepinSouth</u>
- Project email: <u>Hennepin.South@minneapolismn.gov</u>
- Virtual meetings for the foreseeable future



## **QUESTIONS?**

**Becca Hughes** 

612-673-3594 rebecca.hughes@minneapolismn.gov

JoNette Kuhnau

651-643-0464 jonette.kuhnau@kimley-horn.com